### **FEMA National Watch Center**

# Daily Operations Briefing

Saturday, November 16, 2024 8:30 a.m. ET



# National Current Ops / Monitoring

#### New Significant Incidents / Ongoing Ops

No significant incidents / operations

#### **Hazard Monitoring**

- Heavy Snow Pacific Northwest and Northern Plains
- Freezing Rain Pacific Northwest and the Northeast
- Elevated Fire Weather Mid-Atlantic to the Northeast
- Tropical Activity:
  - Atlantic:
    - Tropical Storm Sara
  - Eastern Pacific:
    - Disturbance 1: Low (10%)

#### **Disaster Declaration Activity**

FMAG Approval: Jennings Creek/Sterling State Park Fire – NY

#### **Event Monitoring**

No significant events



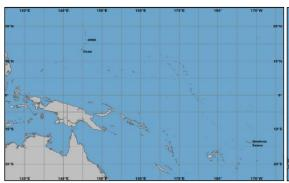
## **Tropical Outlook**

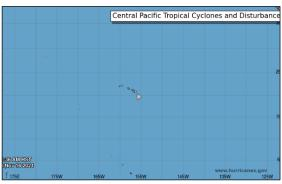
**Western Pacific** 

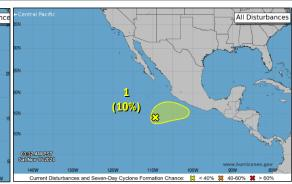
**Central Pacific** 

**Eastern Pacific** 

**Atlantic** 









- No tropical cyclones expected during the next 7 days
- No tropical cyclones expected during the next 7 days

#### Disturbance 1: (as of 7:00 a.m. ET)

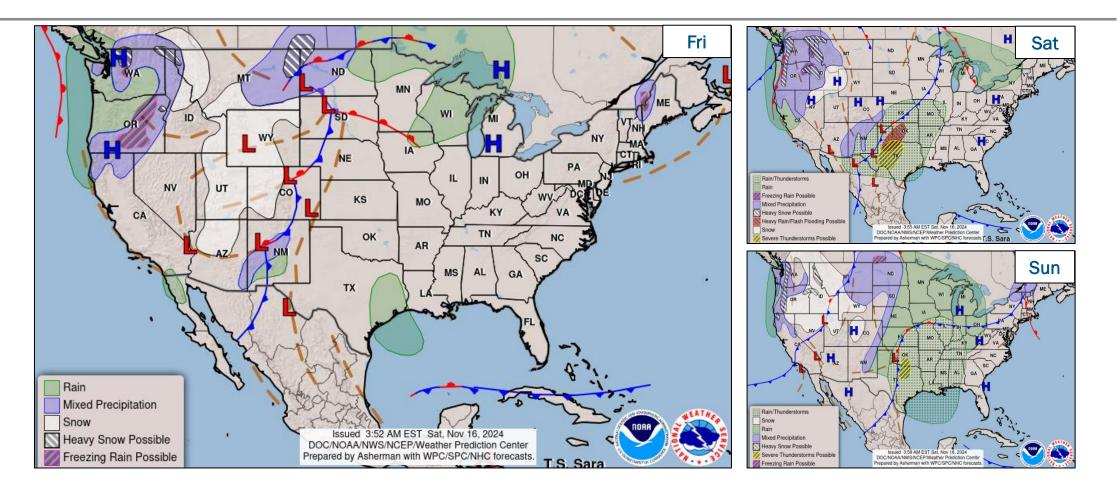
- Located off the coast of southwest Mexico
- Conditions marginally favorable for slow development
- Formation chance: 48-hour Low (10%);7-day Low (10%)

### <u>Tropical Storm Sara:</u> (Advisory #11A, as of 7:00 a.m. *ET*)

- Located 25 miles SE of Isla Roatan, Honduras
- Maximum sustained winds of 45 mph
- Present movement is stationary
- Sara is expected to dissipate Sunday night or Monday as it crosses the southern portion of the Yucatan Peninsula

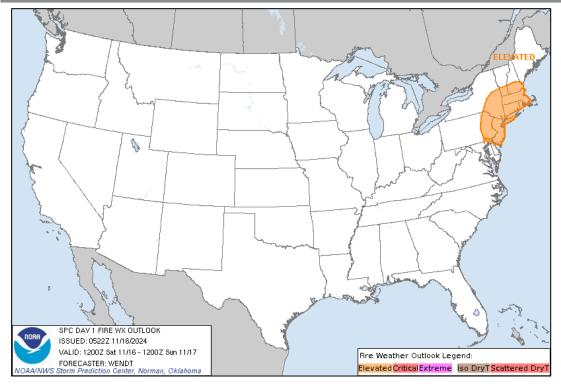


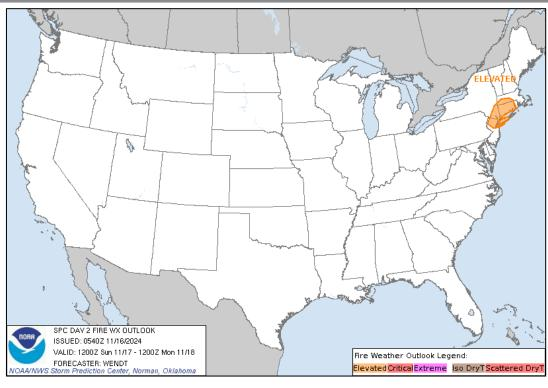
### **National Weather Forecast**





### **Fire Weather Outlook**

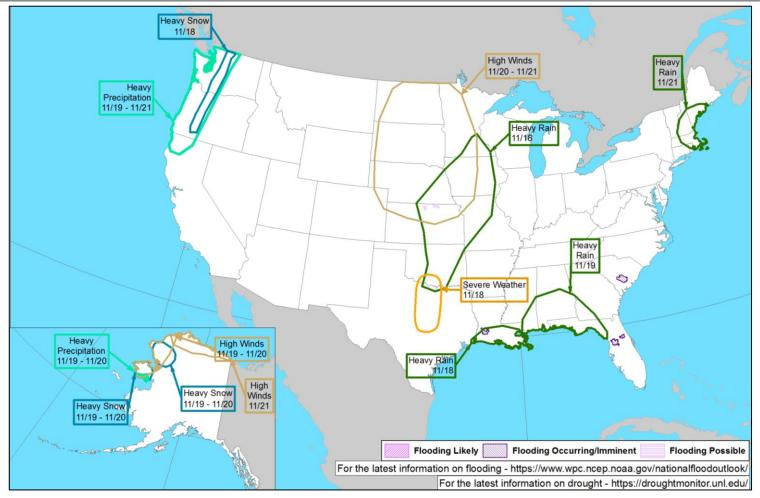




Today



### Hazards Outlook - Nov 18-22

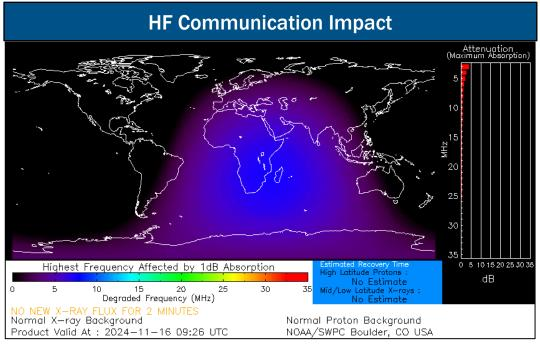





# **Space Weather Outlook**

Minor	Space Weather Activity	Geomagnetic Storms	Solar Radiation	Radio Blackouts	
Past 24 Hours	Minor	None	None	R1	
Next 24 Hours	None	None	None	None	

For further information on NOAA Space Weather Scales refer to: <a href="http://www.swpc.noaa.gov/noaa-scales-explanation">http://www.swpc.noaa.gov/noaa-scales-explanation</a> For further information on Sunspot Activity refer to: <a href="https://www.swpc.noaa.gov/phenomena/sunspotssolar-cycle">https://www.swpc.noaa.gov/phenomena/sunspotssolar-cycle</a>







### **FEMA Common Operating Picture**

Offices

**Virtual Joint Field Offices** 

21 Cadres ≤ 25% Availability

108+14 **Disasters** 

**Emergency Declarations** 

Missions

**Direct Housing RSF-Supported Disasters** 

**Joint Recovery** Offices

#### N-IMATs Saturday **FEMA HO** Denver, CO Nashville, TN JFO/VJFO November 16, 2024 3 Teams Available DR-4760-ND DR-4832-TN 2 **NWC NRCC** Closing Nov 29 R-X IMAT 3/1 8:30 a.m. ET Reconstituting Red Monitoring Steady State 1/0 White NC (Sep 30) **FEMA REGIONS** 2/0 0 3 Blue FL (Sep 23) RRCC 0 0 Watch 4/0 13 0 0 Reconstitutir Rostered Gold A FEMA HO Monitoring Precipitation 3/1 12 0 0 Precipitation ∧ Regional Offices Alt. Location Rostered HS 3/0 0 0 Monitoring III Rostered Field Offices R-IMATs Monitoring I۷ Level III Joint Recovery **Creek Fire** Monitoring Rostered ≤ 3 Teams Available Direct Housing VI Monitoring Rostered Demobilizing Monitoring Rostered Active RSI **North Carolina** Monitoring VIII Rostered Ш USVI (Oct 30) DR-4827-NC Pre-Positioned Rostered Monitoring N-IMAT White (Hickory) Alaska Ш Demobilizing MERS Monitoring Х Rostered **Federal Staging** Notes: IV-1 GA (Oct 5) South Carolina Incident Support State EOCs: NRCC/RWCs/RRCCs: DR-4829-SC RIV RRCC:TC OK/NM/CO: Severe IV-2 FL (Oct 6) DR-4835-SC Distribution Helene/Milton MERS RII RWC: Bldg. Maint HI/OK/CT/NY: V Peridot, AZ Commonwealth of Northern Mariana DR-4833-SCA Georgia CO: US-50 closure VI-1 1 R-IX IMAT-2 DR-4830-GA Islands Large Fires · GA: Flooding R-IV IMAT-1 (Atlanta) • FL: TC Milton VI-2 FL/NC/TN/ ISB Alpha (Atlanta) VA: TC Helene MFRS VII Demobilizing State Activation TX: Tropical Activity UT: EMAC Deployment Full WY: Election VIII Demobilizing Partial St. Croix/St. Thomas, VI Monitoring · DC: Inauguration IX-1 FL (Oct 11) DR-4841-VI Declared Guam · R-II IMAT (A/B) IX-2 AZ (Oct 8) Alabama TC Helene/Milton Χ TN (Sep 29) Florida **Volunteer Force** SMT Atlanta (Montgomery) DR-4834-FL SMT Sterling (Montgomery) Rostered Deployed Fully Mission Capable (FMC) N-IMAT Blue (Tallahassee) 7.840 SMT Tracy (Selma) Partially Mission Capable (PMC) R-IV IMAT-2 (Tallahassee) Surge Capacity Force R-IX IMAT-1 (Tampa) Rostered **Deployed** Puerto Rico/U.S. Virgin Islands American Samoa MERS 8.969 (+12)

#### IM Workforce

14,052 (+10) Assigned 3,979 (-2) Unavailable 9,109 (-47) Deployed

7% (+1) / 964 (+59) Available

### **IM Cadre Availability**

Acquisitions: 18% (40/224); Civil Rights: 16% (27/170); Disaster Emergency Communications: 10% (39/389); Disaster Field Training Operations: 19% (19/99); Disability Integration: 2% (1/42); Disaster Survivor Assistance: 7% (84/1,203); External Affairs: 10% (52/515); Environmental Planning and Historic Preservation: 6% (51/845); Field Leadership: 7% (10/150); Financial Management: 11% (27/238); Hazard Mitigation: 3% (42/1,208); Human Resources: 2% (4/179); Individual Assistance: 6% (146/2,614); Interagency Recovery Coordination: 14% (45/331); Information Technology: 6% (41/711); Logistics: 1% (20/1,662); Operations: 9% (32/357); Public Assistance: 9% (210/2,292); Planning: 2% (7/449); Safety: 9% (9/95); Security: 8% (11/139)

#### **MERS**

36 Assigned 0 Unavailable

25 Deployed

11 Available 26 Available

### **US&R**

28 Assigned 2 Unavailable 0 Deployed

52 Assigned 4 Unavailable 48 (31 FCOR) Deployed

**FCO** 

≤ 1 Type

0 Available

# Jennings Creek Fire - Orange County, NY

Fire Name	Acres Acres		Percent	Everystions	Structures (Homes / Other)			Fatalities /	
(County, ST)	FMAG #	Burned	Contained	Evacuations	Threatened	Damaged	Destroyed	Injuries	
Jennings Creek Fire	XXXX-FM-NY	2,100	65%	M: 0	H: 500	H: 0	H: 0	0/0	
(Orange, NY) <b>FINAL</b>				V: 0	0: 150	0: 0	0: 0		

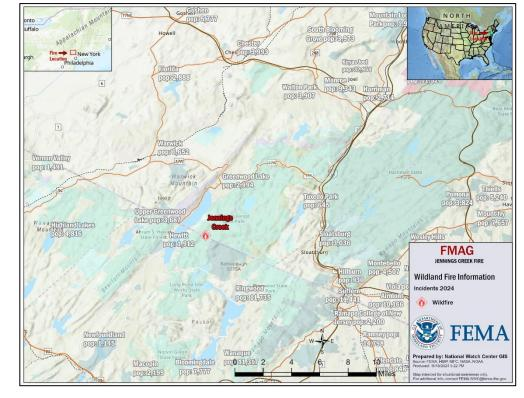
<u>Situation:</u> The Regional Administrator for FEMA Region II approved a Fire Management Assistance Grant (FMAG) for the Jennings Creek / Sterling State Park Fire threatening the communities of Warwick and Tuxedo Park, NY (pop. 32k).

#### State / Local Response:

NY SEOC at Monitoring (Wildfires)

#### FEMA / Federal Response:

- FMAG approved Nov 15
- FEMA Region II: RWC is Monitoring; RRCC is Rostered
- FEMA NWC is Monitoring
- All numbers above reflect status at the time of the FMAG request
- The fire has burned 4,756 acres and is 69% contained; fire officials have stated to the media the fire is between 70-90% contained, this will be the final report





# **Joint Preliminary Damage Assessments**

Region	State / Location	Incident	IA PA	Number of Counties/Jurisdictions Requested Complete		Start - End
IV GA	Severe Flooding Nov 6-7	IA	0	0	N/A	
		PA	18 (+12)	0	11/19 - TBD	
VII MO	Severe Weather Nov 3-9	IA	0	0	N/A	
		PA	14	0	11/18 - TBD	
VIII ND	Straight-Line Winds and Wildfires Oct 5-6	IA	0	0	N/A	
		PA	2	0	11/15 - TBD	



# **Declaration Requests in Process – 11**

State / Tribe / Territory - Incident Description	Туре	IA	PA	НМ	Requested
OH - Train Derailment	DR	Х	Х	Х	Jul 3, 2023
NY – Severe Storms, Tornadoes, Straight-line Winds, and Flooding	EM		Х		Jul 20
MI - Severe Storm and Tornadoes (APPEAL)	DR	Х		Х	Sep 11
ID - Gwen Fire	DR	Х		Х	Oct 9
PR - Tropical Storm Ernesto	DR		Х	Х	Oct 15
CTCR* - Swawilla Fire and Bridge Creek Fire	DR		Х	Х	Oct 15
OR - Wildfires	DR		Х	Х	Oct 21
KY – Severe Storms, Straight-line Winds, Flooding, Landslides, and Mudslides	DR		Х	Х	Oct 24
WV - Remnants of Hurricane Helene	DR	Х		Х	Oct 25
NVKI** - Severe Storm and Flooding	DR	Х	Х	Х	Nov 4
NVKW*** - Severe Storm and Flooding	DR	Х	Х	Х	Nov 4

<sup>\*</sup>Confederated Tribes of the Colville Reservation, \*\*Native Village of Kipnuk, \*\*\*Native Village of Kwigillingok





Helping people before, during, and after disasters.



Scan to subscribe to this briefing.