### **FEMA National Watch Center**

# Daily Operations Briefing

Wednesday, September 22, 2021 8:30 a.m. ET



### National Current Ops / Monitoring

#### New Significant Incidents / Ongoing Ops

Wildfire Activity – Western U.S.

#### **Hazard Monitoring**

- Severe thunderstorms Ohio Valley
- Heavy rain and flash flooding possible Great Lakes and Appalachians
- Tropical Activity:
- Atlantic:
  - Tropical Depression Peter; Tropical Depression Rose
  - Disturbance 1: High (90%)
  - Disturbance 2: Med (50%)
- Eastern Pacific:
  - Disturbance 1: Med (50%)
- Western Pacific:
  - Invest 99W

#### **Disaster Declaration Activity**

None

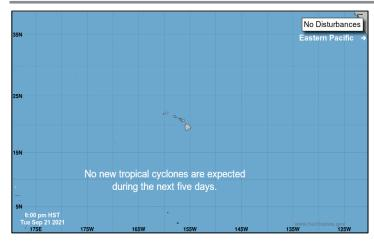
#### **Event Monitoring**

United Nations General Assembly



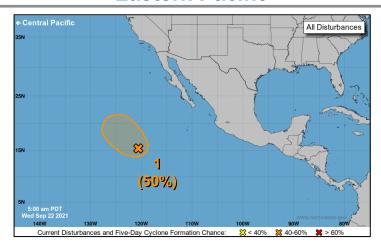
### **Tropical Outlook - Five Day**

#### **Central Pacific**



 No new tropical cyclones expected during the next five days

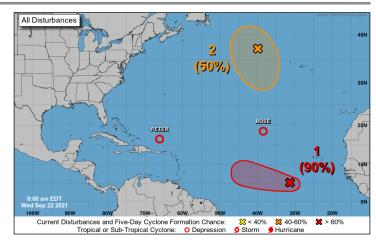
#### **Eastern Pacific**



#### Disturbance 1 (as of 8:00 a.m. ET)

- Located several hundred miles SW of the southern tip of the Baja California peninsula
- Moving NW at 10-15 mph
- Formation chance: 48 hours: Med (40%); 5 days: Med (50%)

#### Atlantic



#### Tropical Depression Peter (Advisory #15 as of 5:00 a.m. ET)

See next slide

#### Tropical Depression Rose (Advisory #13 as of 5:00 a.m. ET)

See next slide

#### **Disturbance 1** (as of 8:00 a.m. ET)

- Located a few hundred miles SW of the Cabo Verde Islands
- Moving W at 10-15 mph
- Formation chance: 48 hours: High (90%); 5 days: High (90%)

#### Disturbance 2 (as of 8:00 a.m. ET)

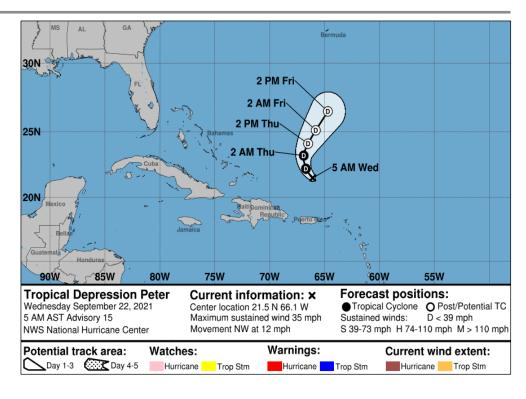
- 500 miles WNW of the westernmost Azores
- Formation chance: 48 hours: Low (30%); 5 days: Med (50%)



### **Tropical Depression Peter - Atlantic**

#### **Situation** (Advisory #15 as of 5:00 a.m. ET)

- 215 miles N of San Juan, Puerto Rico
- Moving NW at 12 mph
- Maximum sustained winds 35 mph
- Expected to degenerate to a remnant low by Thursday
- Rainfall around the southern periphery of Peter could produce rainfall totals of 1-2 inches with accumulations up to 9 inches, across the Virgin Islands and Puerto Rico through Thursday morning

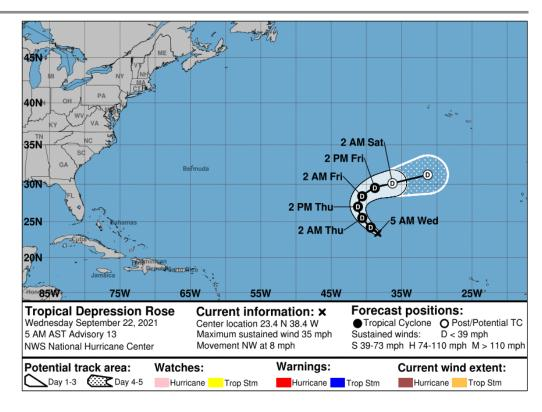




### **Tropical Depression Rose - Atlantic**

#### Situation (Advisory #13 as of 5:00 a.m. ET)

- 1,065 miles WNW of the Cabo Verde Islands
- Moving NW at 8 mph
- Maximum sustained winds 35 mph
- Expected to degenerate into a remnant low by Friday night

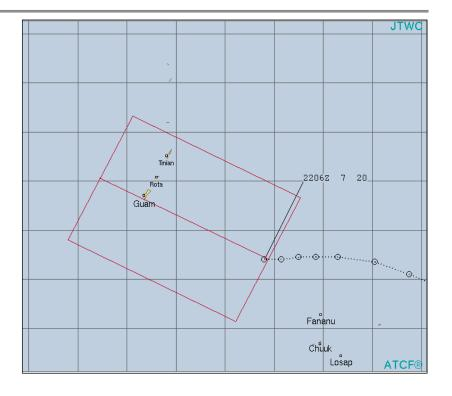




### **Invest 99W - Western Pacific**

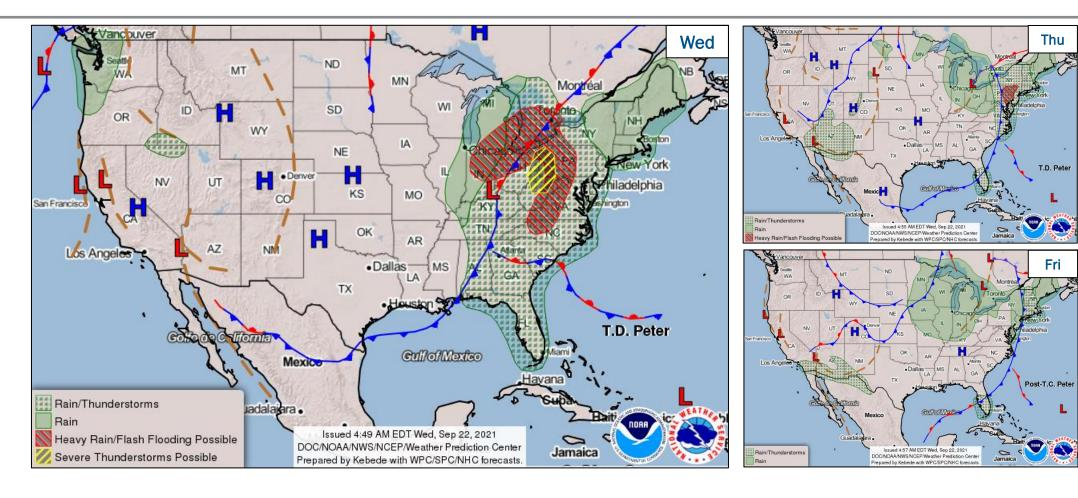
#### Situation (as of 8:00 a.m. ET)

- 375 miles ESE of Guam
- Moving W at 8 mph
- 1 to 3 inches of rainfall along with 20 to 25 mph winds
- Expected to become a tropical cyclone tomorrow as it passes near or over the Marianas



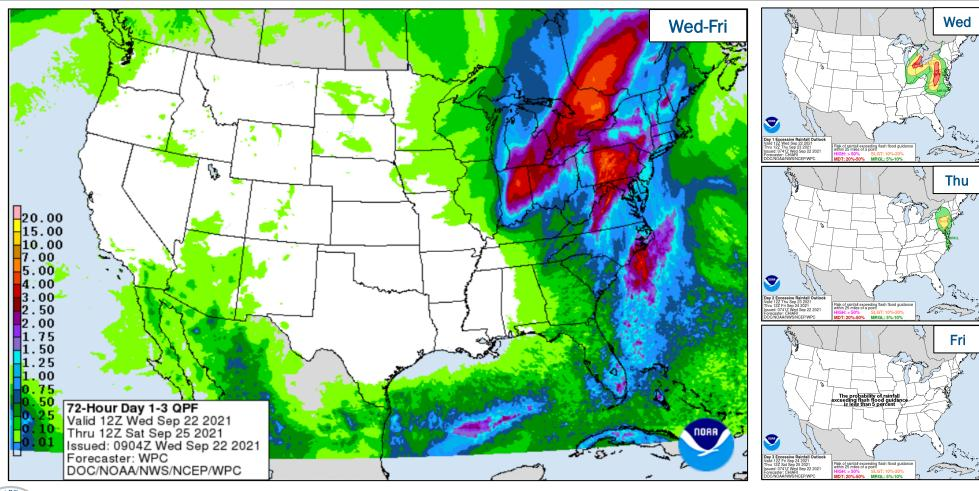


### **National Weather Forecast**





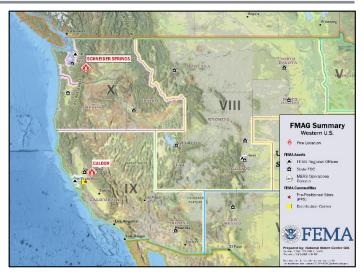
### **Precipitation & Excessive Rainfall**





# **Wildfire Summary**

Fire Name	FMAG #	Acres Burned	Percent Contained	Evacuations	Structures	Fatalities ,		
(County, ST)					Threatened	Damaged	Destroyed	Injuries
Caldor (El Dorado, CA)	5413-FM-CA	219,578 (+477)	76%	M: 420	H: 1,340	H: 53	H: 782	0/19
				V: 0	O: 44	0: 28	0: 221	
Schneider Springs (Yakima, WA)	5415-FM-WA	105,445	24.0/	M: 240	H: 1,658*	H: 0	H: 0	0/16
		(+592)	31%	V: O	0: 0	0: 0	0: 0	0/16



<sup>\*</sup>Structures are a mix of residential, commercial, and other minor structures
(Evacuations: M = Mandatory / V = Voluntary; Structures: H = Homes and Mixed Commercial/Residential / O = Non-residential Commercial/Other Minor Structures)



# National Fire Activity (as of Sep 22)

### **National Preparedness Level**

PL4

Initial Attack Activity (24-hour period)	Light (65 fires)
New large fires:	1 (-1)
Large fires contained:	2 (-1)
Uncontained large fires:	49 (-11)
Cumulative Acres Burned	5,988,174 (+378,309)
Total Responders (2021 Fire Season)	16,067 (-2,728)
Type 1 IMTs deployed	9 of 16
Type 2 IMTs deployed	17 (+2) of 33



Preparedness Levels Legend							
PL1	Minimal fire activity; many resources available						
PL 2	Large wildland fires burning throughout country; resources mobilized from other areas						
PL3	Wildfire activity ongoing throughout 25% of county; National Interagency Coordination Center (NICC) sets priorities, allocates resources, and mobilizes assets at national level						
PL 4	High levels of fire activity and areas are competing for firefighting resources; 60% of the nations wildland firefighting resources committed						
PL 5	Extremely high levels of fire activity; 80% of nations firefighting resources committed						



# **Joint Preliminary Damage Assessments**

Region State / Location	State /	Insident	IA	Number of	Charle Fred	
	Location	Incident	PA	Requested	Complete	Start - End
NIII	Severe Storms and Flooding	IA	0	0	N/A	
	NH	Jul 29-30	PA	2	2 (+2)	8/30 - 9/21
		Severe Storms and Flooding	IA	0	0	N/A
MA	Jul 16-21	PA	5	0	8/10 - TBD	
	25	Tropical Depression Ida	IA	1	1	9/9 - 9/9
DE	Sep 1	PA	1	0	TBD	
		Tropical Depression Ida	IA	2	2	9/13 - 9/13
III MD	Sep 1	PA	2	0	TBD	
VA	Flooding and Mudslide	IA	1	1	9/16 - 9/16	
	Aug 30	PA	1	0	9/21 - TBD	
IV MS	Tropical Cyclone Ida	IA	8	8	9/9 - 9/12	
	Aug 29		21 & MBCI*	0	9/20 - TBD	

<sup>\*</sup>MBCI - Mississippi Band of Choctaw Indians

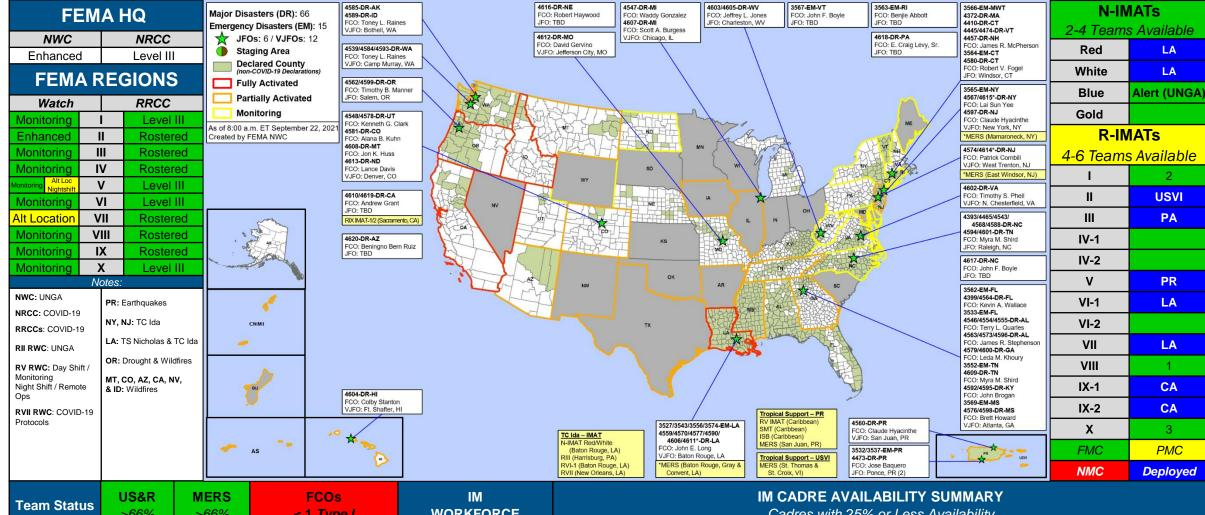


# **Declaration Requests in Process - 8**

State / Tribe / Territory - Incident Description	Туре	IA	PA	НМ	Requested
NH – Severe Storms and Flooding	DR		Х	Х	Sep 11
VT – Severe Storms and Flooding	DR		Х	Х	Sep 13
MT – Richard Springs Fire	DR		Х	Х	Sep 17
DE – Remnants of Hurricane Ida	DR	Χ	Х	Х	Sep 17
NY - Remnants of Tropical Storm Fred	DR	Χ	Х	Х	Sep 17
KY – Severe Storm and Flooding (Appeal)	DR	Χ		Х	Sep 20
TX – Ongoing Border Crisis	EM		Х	Х	Sep 20
NH – Severe Storms and Flooding	DR		Х	Х	Sep 20



### **FEMA Common Operating Picture**



Team Status	<b>US&amp;R</b> >66%	MERS >66%	FCOs <u>&lt;</u> 1 Type I	IM WORKFORCE		
Assigned:	28	36	58	14,366 (+2)		
Unavailable	5	0	3 (+1)	3,640 (+5)		
Deployed:	0	10	52 (+2) (29 FCOR)	7,754 (-36)		
Available:	23	26	3 (-3)	21% / 2,972 (+21)		

### Cadres with 25% or Less Availability

Civil Rights: 13% (15/112); Disaster Field Training OPS: 23% (29/126); Disability Integration: 18% (11/61) Disaster Survivor Assistance: 24% (285/1,201); External Affairs: 16% (82/528); Environmental Planning and Historic Preservation: 25% (211/834); Field Leadership: 13% (20/151); Hazard Mitigation: 13% (176/1,314); Human Resources: 19% (38/203); Individual Assistance: 16% (436/2,645); Information Technology: 14% (86/606); Logistics: 23% (333/1,437); National Disaster Recovery Support: 20% (55/270); Operations: 12% (44/374); Public Assistance: 21% (610/2,845); Planning: 8% (37/456); Safety: 13% (11/84): Security 23% (31/136)



Helping people before, during, and after disasters.



Scan to subscribe to this briefing.