

# **FEMA**

# Daily Operations Briefing Friday, October 5, 2018 8:30 a.m. EDT

Significant Activity – Oct 4-5



### Significant Events: None

#### **Tropical Activity:**

- Atlantic Tropical Storm Leslie; Disturbance 1
- Eastern Pacific Hurricane Sergio (CAT 3); Disturbance 1
- Central Pacific Tropical Storm Walaka
- Western Pacific No activity affecting U.S. interests

### Significant Weather:

- Strong to severe thunderstorms Southern Plains through Midwest and Great Lakes
- Heavy rain and possible flash flooding- Southern Plains to Great Lakes

### **Declaration Activity:**

- Major Disaster Declaration Request Kansas
- Major Disaster Declaration Request Virginia
- Amendment No.4 to FEMA-4382-DR-CA

# Tropical Outlook – Atlantic

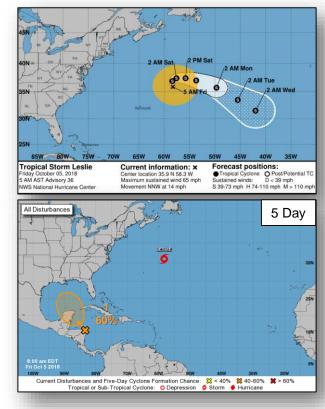
<u>Tropical Storm Leslie</u> (Advisory #36 as of 5:00 a.m. EDT)

- 445 miles NE of Bermuda
- Moving NNW at 14 mph
- Maximum sustained winds 65 mph
- · Little change in strength over next several days
- Tropical storm force winds extend 290 miles
- Large swells will continue to affect portions of the southeast over next few days; swells expected to increase near the coast of New England today
- No coastal watches or warnings in effect

### Disturbance 1 (as of 8:00 a.m. EDT)

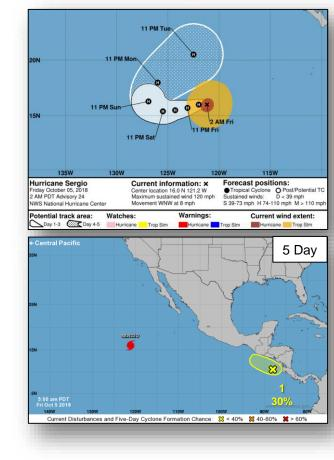
- Near the eastern border of Honduras and Nicaragua
- Moving slowly NW
- Tropical depression could form by late this weekend or early next week over northwestern Caribbean Sea or southern Gulf of Mexico
- Formation chance through 48 hours: Low (30%)
- Formation chance through 5 days: Medium (60%)





# Tropical Outlook – Eastern Pacific





Hurricane Sergio (CAT 3) (Advisory #24 as of 5:00 a.m. EDT)

- 875 miles WSW of the southern tip of Baja of California, Mexico
- Moving WNW at 8 mph
- Maximum sustained winds 120 mph
- Gradual weakening is forecast during next several days but expected to remain a hurricane through the middle of next week
- No threat to U.S. interests

### Disturbance 1 (as of 8:00 a.m. EDT)

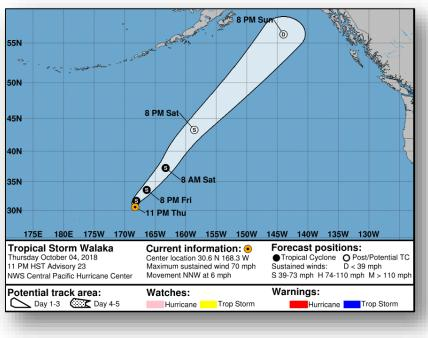
- Located just offshore of the Pacific coast of southern Nicaragua
- Expected to drift N or NW next several days
- Some slow development is possible if it remain offshore of the coast of Central America
- Formation chance through 48 hours: Low (20%)
- Formation chance through 5 days: Low (30%)

# Tropical Outlook – Central Pacific



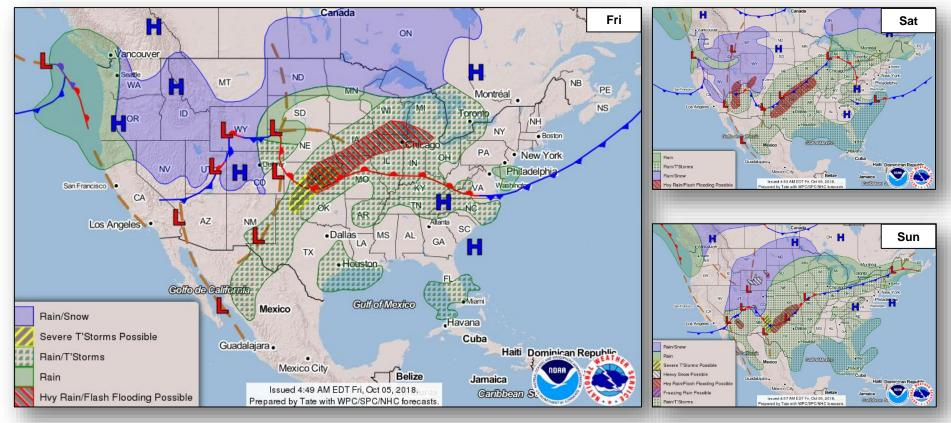
Tropical Storm Walaka - FINAL (Advisory #23 as of 5:00 a.m. EDT)

- 910 miles NW of Honolulu, HI
- Moving NNW at 6 mph
- Maximum sustained winds 70 mph
- Steady weakening is forecast during next 48 hours; expected to become a post-tropical low by Saturday evening
- Tropical storm force winds extend 175 miles
- Swells will continue to affect portions of Hawaii today



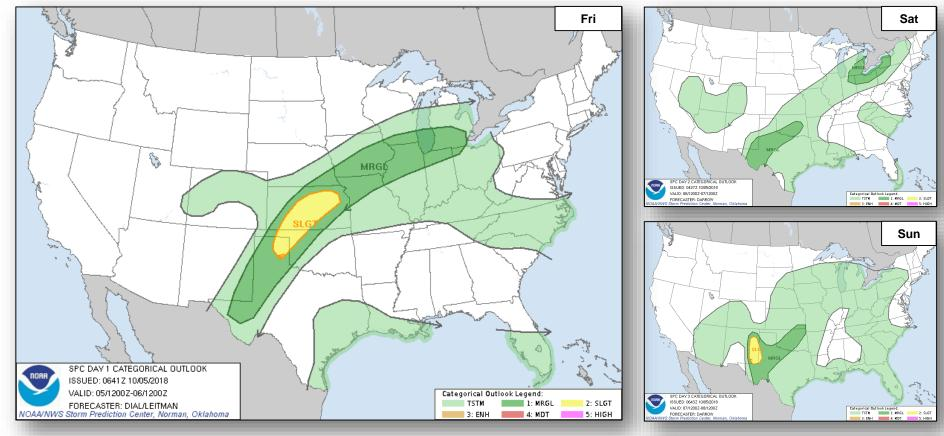
# National Weather Forecast





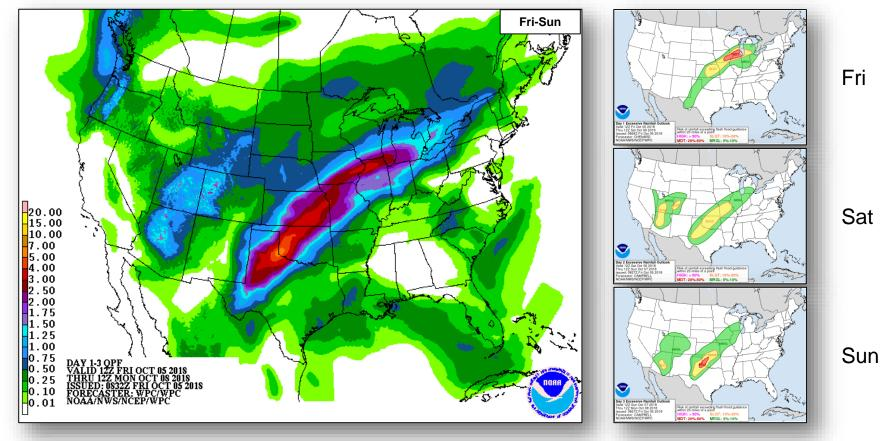
# Severe Weather Outlook





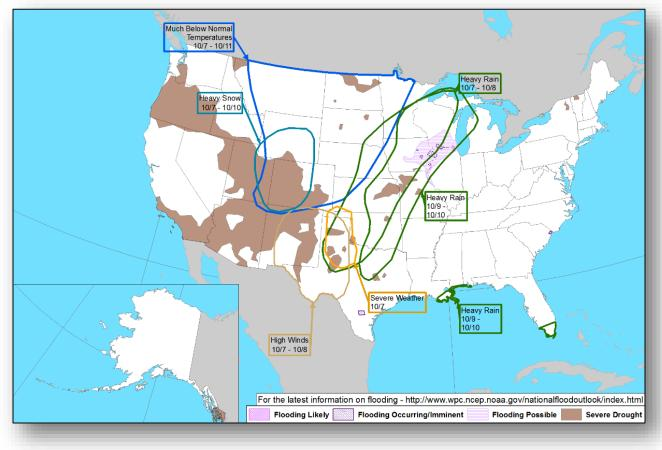
# Precipitation / Excessive Rainfall Forecast





## Hazards Outlook – Oct 7-11

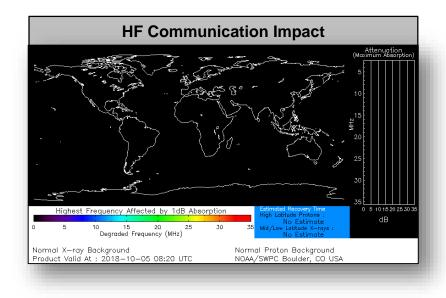





# Space Weather



	Space Weather Activity	Geomagnetic Storms	Solar Radiation	Radio Blackouts		
Past 24 Hours	None	None	None	None		
Next 24 Hours	None	None	None	None		
For further information on NOAA Space Weather Scales refer to: <u>http://www.swpc.noaa.gov/noaa-scales-explanation</u>						





# Joint Preliminary Damage Assessments



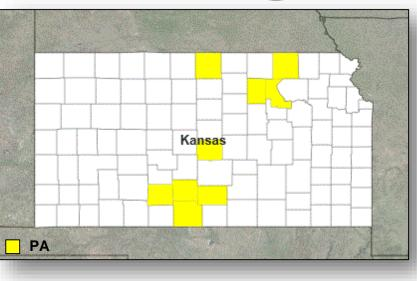
Pagion	State /	Event	IA / PA	Number of Counties		Start – End
Region	Location	Event		Requested	Completed	Start – Enu
	PA	Severe Weather July 21 – 27, 2018	IA	12	12	9/19 – 9/27
	ΓA		PA	14	11	9/20 – TBD
	PA	Severe Weather August 10 – 15, 2018	IA	14	14	9/20 – 9/27
	FA		PA	15	10	9/19 – TBD
	PA	Flooding August 31, 2018	IA	2	2	9/24 — 10/1
			PA	1	0	9/27 – TBD

# **Declaration Request**

### <u>Kansas</u>

- The Governor requested a Major Disaster Declaration on September 25, 2018
- For severe storms, straight-line winds, and flooding that occurred September 1-8, 2018
- Requesting:
  - $\circ~$  Public Assistance for nine counties
  - Hazard Mitigation statewide



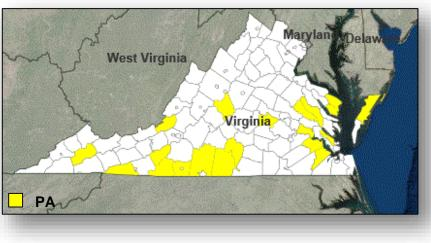


# **Declaration Request**



### <u>Virginia</u>

- The Governor requested a Major Disaster Declaration on October 3, 2018
- For Hurricane Florence that occurred September 8-21, 2018
- Requesting:
  - $\circ~$  Public Assistance for 20 counties and 6 independent cities
  - $\circ~$  Hazard Mitigation for the entire commonwealth



# Disaster Requests & Declarations



Declaration Requests in Process					Requests APPROVED (since last report)	Requests DENIED (since last report)
5	IA	PA	нм	Date Requested	0	0
PA – (Appeal) DR Severe Storms, Flooding, and Landslides		x	x	September 7, 2018		
NC – DR (Appeal) Severe Storms, Flooding, Landslides, and Mudslides	x	х	х	September 19, 2018		
SD – (Appeal) Severe Storms and Flooding		x	x	September 25, 2018		
KS – Severe Storms, Straight-line Winds, and Flooding		x	х	September 25, 2018		
VA – Hurricane Florence		x	x	October 3, 2018		

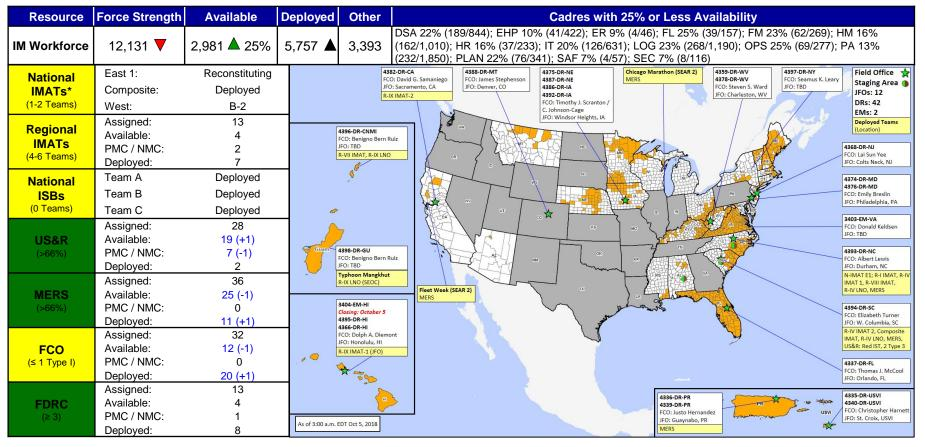
## **Disaster Amendments**



Amendment	Date Issued	Action
Amendment No. 4 to FEMA-4382-DR-CA	October 4, 2018	Adds 1 county for Public Assistance

# Readiness – Deployable Teams and Assets





\* B-2 Status: Assemble  $\leq$  2-hrs, On Site  $\leq$  18-hrs; B-48 Status: Assemble and deploy  $\leq$  48hrs; Charlie Status: No team assemble time requirement

# FEMA Readiness – Activation Teams



Status		Activated Team	Activation Level	Activation Times	Reason / Comments
<b>NWC</b> (5 Teams)	Steady State				
<b>NRCC</b> (2 Teams)	Available				Gold Team / October
HLT	Activated				
RWC / MOCs (10 Regions)	Steady State				
<b>RRCCs</b> (10 Regions)	Available				

### Backup Regions: VI, VIII, & V



# FEMA's mission is helping people before, during, and after disasters.