

FEMA

Daily Operations Briefing Thursday, November 16, 2017 8:30 a.m. EST

Significant Activity – Nov 15-16



Significant Events: None

Tropical Activity:

- Atlantic Disturbance 1 Low (10%)
- Eastern Pacific No tropical cyclones expected next 48 hours
- Central Pacific No tropical cyclones expected next 48 hours
- Western Pacific No activity affecting U.S. interests

Significant Weather:

- Heavy snow possible Pacific Northwest, Northern Intermountain, & Northern Rockies
- Flash flooding possible California
- Space Weather:
 - Past 24 hours None
 - Next 24 hours None

Earthquake Activity: No significant activity

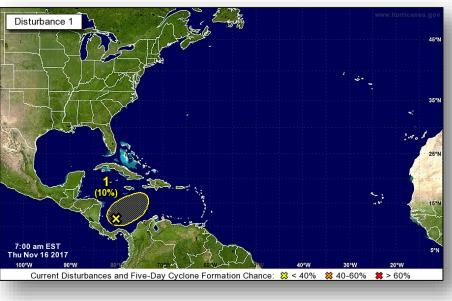
Declaration Activity: None

Tropical Outlook – 48-hour



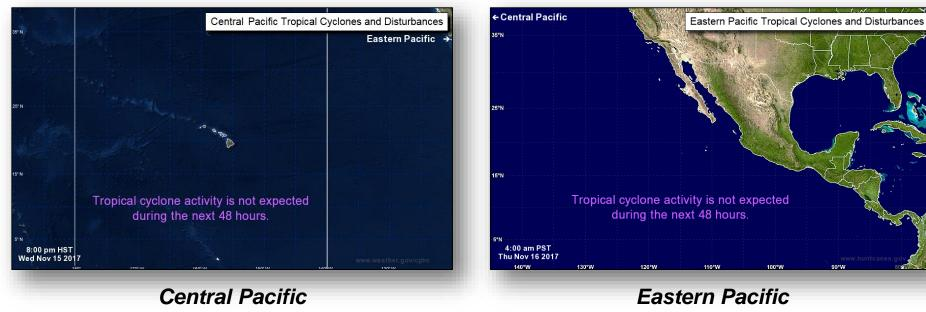
Disturbance 1 (as of 7:00 a.m. EDT)

- An elongated area of low pressure that extends from southwest to northeast across the central Caribbean Sea is producing a large area of disorganized shower and thunderstorm activity
- Heavy rainfall is possible over portions of the northwestern coast of Colombia, Hispaniola, and Puerto Rico during the next few days
- Environmental conditions are expected to prevent any significant development
- Formation chance through 48 hours: Low 10 %
- Formation chance through 5 days: Low 10%



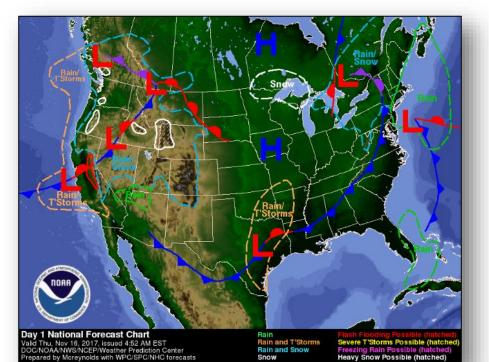
Tropical Outlook – Pacific





National Weather Forecast







Tomorrow

Day 2 National Forecast Chart Valid Fri, Nov 17, 2017, issued 459 AM EST Thu, Nov 16, 2017 DOC/NOA/NWS/NCEP/Weather Prediction Center Prepared by Mcreynolds with WPC/SFC/NHC forecasts

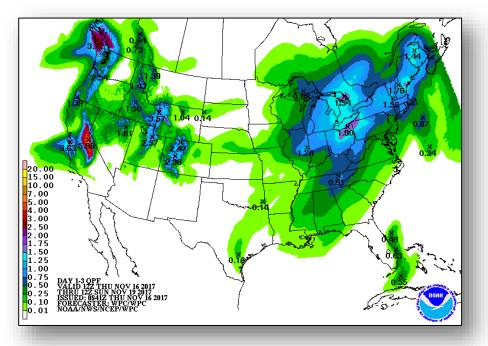
Rain F Rain and T'Storms S Rain and Snow F Snow F

Flash Flooding Possible (hatched) Severe T'Storms Possible (hatched) Freezing Rain Possible (hatched) Heavy Snow Possible (hatched)

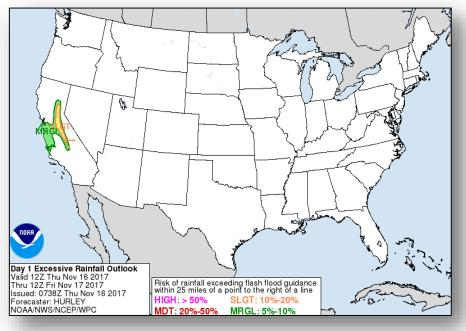
Today

Precipitation Forecast \ Excessive Rainfall





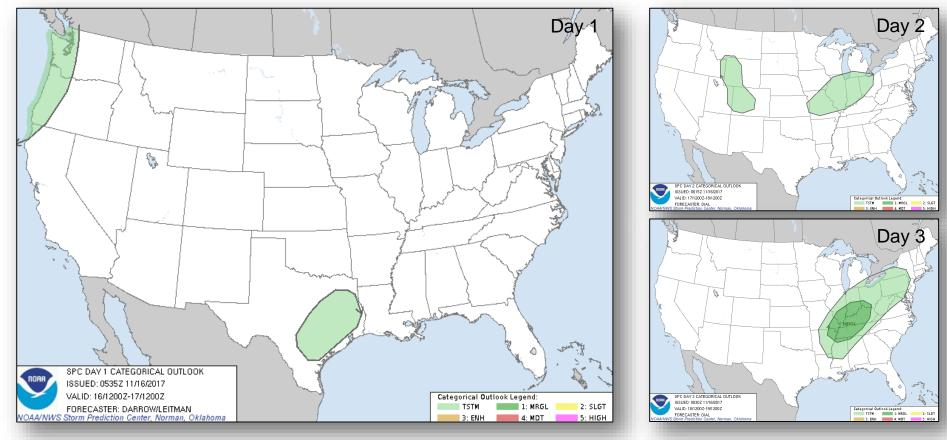
Precipitation Days 1-3



Excessive Rainfall Day 1

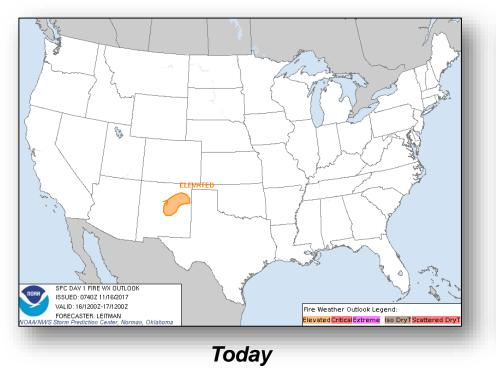
Severe Weather Outlook – Days 1-3

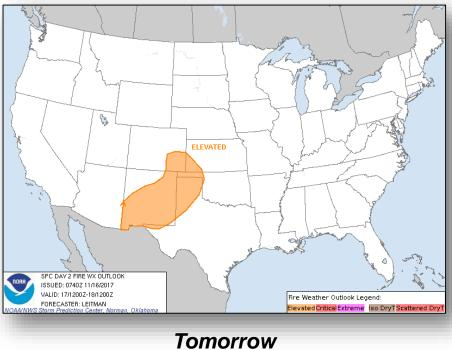




Fire Weather Outlook

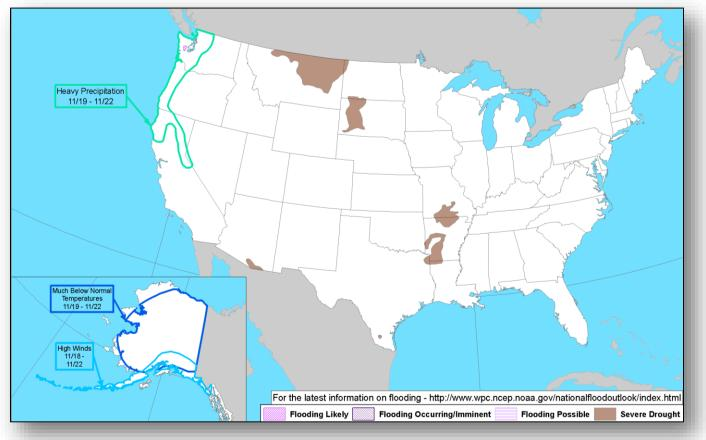






Hazards Outlook – November 18-22

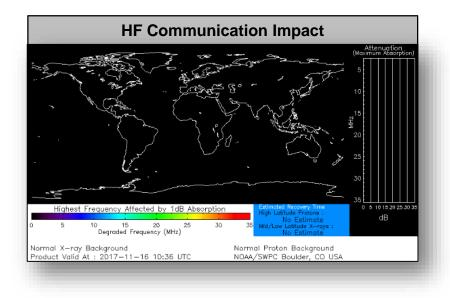


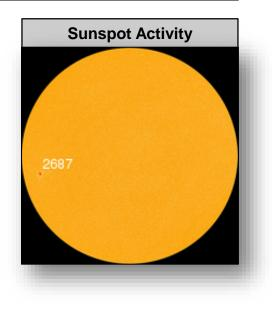


Space Weather



	Space Weather Activity	Geomagnetic Storms	Solar Radiation	Radio Blackouts		
Past 24 Hours	None	None	None	None		
Next 24 Hours	None	None	None	None		
For further information on NOAA Space Weather Scales refer to <u>http://www.swpc.noaa.gov/noaa-scales-explanation</u>						





Joint Preliminary Damage Assessments



Decien	State /	Event		Number of Counties		Start – End
Region	Location			Requested	Completed	Start – End
	VT	Severe Storms		0	0	N/A
		October 29-30, 2017	PA	10	0	11/8 – TBD
	NH	Severe Storms		0	0	N/A
I		October 29-30, 2017	PA	10	0	11/6 – TBD
	ME	Severe Storms October 29-30, 2017	IA	0	0	N/A
			PA	14	0	11/15 – TBD
	Pueblo of	Flooding	IA	0	0	N/A
VI	Acoma Tribe (NM)	October 3, 2017	PA	1	0	11/14 – TBD
x	AK	Severe Sea Storms September 28-30, 2017		0	0	N/A
^				1	0	11/13 – TBD

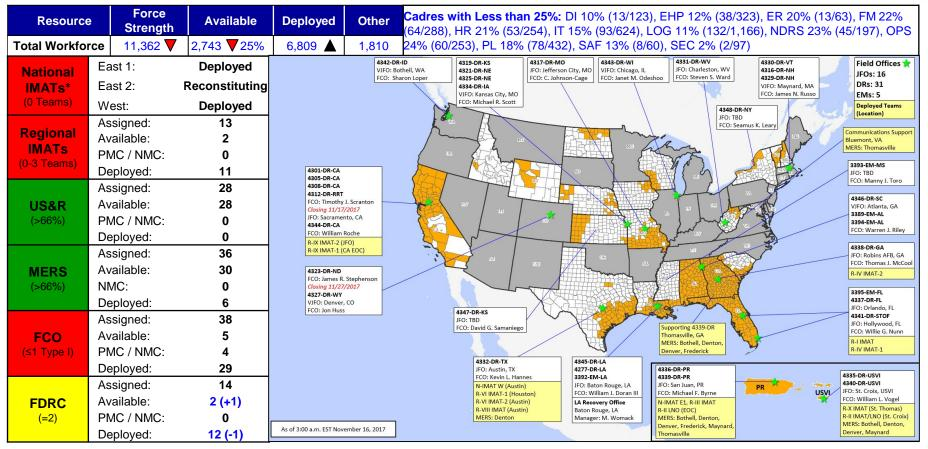
Disaster Requests & Declarations



Declaration Requests in P	Requests APPROVED (since last report)	Requests DENIED (since last report)				
3	IA	PA	нм	Date Requested	0	0
NY – DR Severe Storms, Tornadoes, and Flooding	Х	х	x	August 31, 2017		
MS – DR Hurricane Nate		х	x	October 27, 2017		
AL – DR Hurricane Nate		х	х	October 30, 2017		

Readiness – Deployable Teams and Assets





*B-2 Status: Assemble \leq 2 hours, On Site \leq 18 hours; B-48 Status: Assemble and deploy \leq 48 hours; Charlie Status: No team assemble time requirement

FEMA Readiness – Activation Teams



Resource	Status	Total	Status	Activated Team	Activation Level	Activation Times	Reason/Comments
NWC		5	Steady State				
NRCC		2	Not Activated				
HLT		1	Activated				Hurricane Season
RWCs/MOCs		10	Steady State				
RRCCs		10	Not Activated				

Back-up Regions: V and VII





FEMA's mission is to support our citizens and first responders to ensure that as a nation we work together to build, sustain, and improve our capability to prepare for, protect against, respond to, recover from, and mitigate all hazards.