

# **FEMA**

# **Daily Operations Briefing**

Wednesday, May 17, 2017

8:30 a.m. EDT

### Significant Activity – May 16-17



**Significant Events:** Severe Weather – Southern Plains to Great Lakes

#### **Significant Weather:**

- Severe weather Central Plains to Great Lakes
- Flash Flooding possible Northern/Central Plains to Great Lakes
- Critical/Elevated Fire Weather AZ, NM, TX, SC, FL & GA
- Red Flag Warnings NV, NM, & TX
- Space Weather:
  - Past 24 hours: None observed
  - Next 24 hours: Moderate predicted; geomagnetic storms reaching G2 level likely

**Tropical Activity:** No activity affecting U.S. interests

Earthquake Activity: No significant activity

**Declaration Activity:** None

#### Severe Weather – S. Plains to Great Lakes



#### **Situation**

Widespread severe weather and approximately 26 tornadoes occurred overnight from the Southern Plains to the Great Lakes

#### **Impacts**

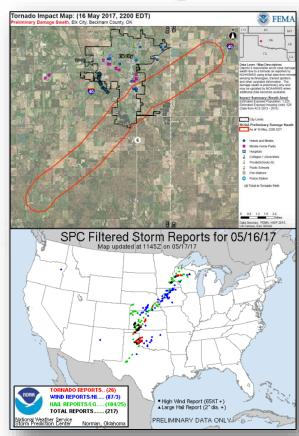
- Oklahoma
  - o Damage sustained in Elk City (pop 12,717), about 110 miles west of Oklahoma City
  - o Approx. 70 homes reported damaged/destroyed
  - o Elk City Police Department phones are down
  - Responders going door-to-door checking for injured/trapped individuals
  - o One fatality (unconfirmed) / Multiple injuries
- · Wisconsin
  - Damage reported in multiple counties
  - Approx. 50 homes reported damaged/destroyed
  - o Two fatalities (unconfirmed) / Multiple injuries
- Two shelters open with no occupants (1 each in OK and KS) (ARC Midnight Shelter Count)
- Minimal power outages (DOE Eagle-I as of 5:00 a.m. EDT)

#### State Response

- WI and OK EOCs Partially Activated for severe weather; all other states not activated
- · Damage assessments ongoing

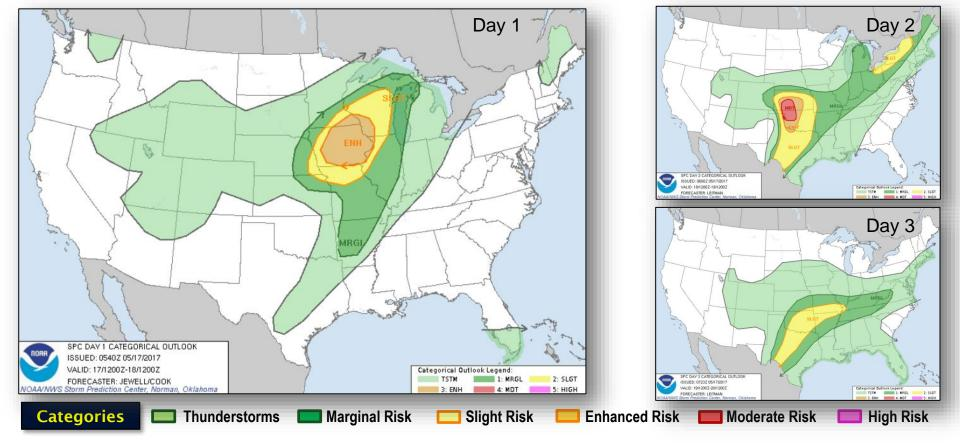
#### **FEMA Response**

- Regions V, VI, VII RWC/MOC remain at Watch / Steady State
- · No requests for FEMA assistance



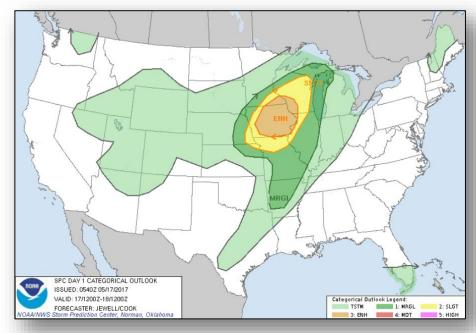
#### Severe Weather Outlook: Days 1-3

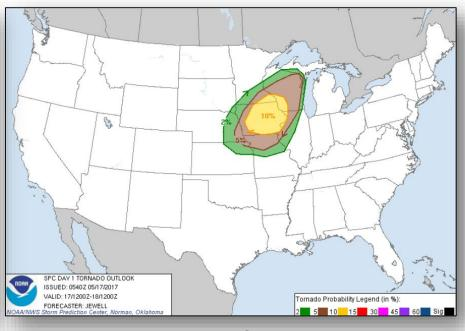




### Severe Weather Outlook: Day 1





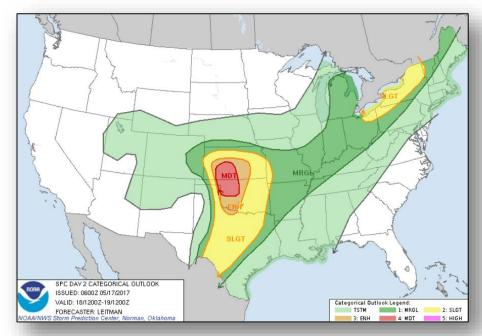


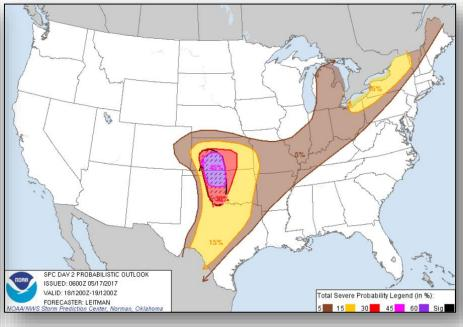
Categorical Outlook

**Tornado Outlook** 

### Severe Weather Outlook: Day 2





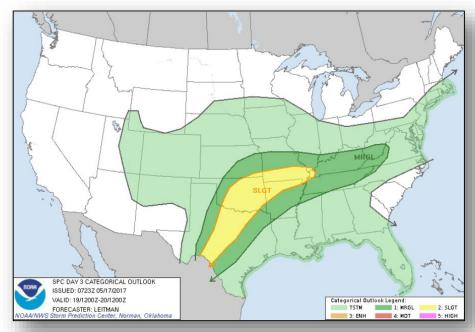


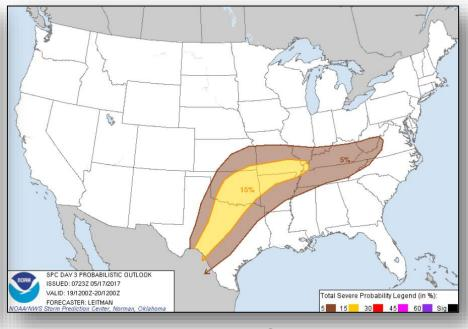
Categorical Outlook

Probabilistic Outlook

### Severe Weather Outlook: Day 3





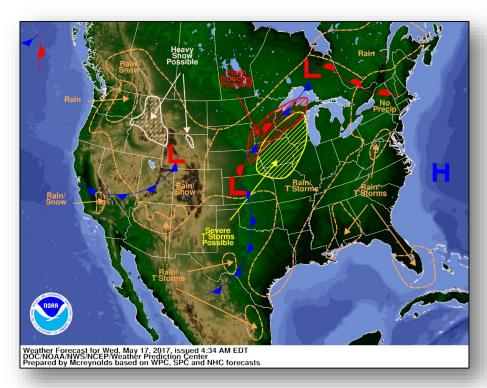


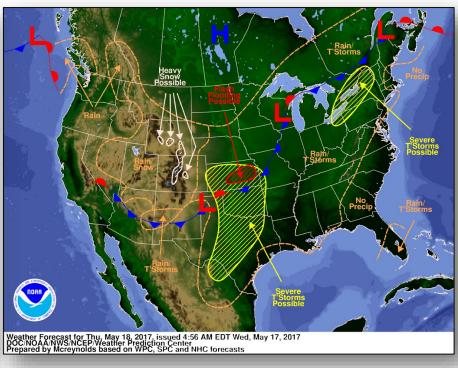
**Categorical Outlook** 

Probabilistic Outlook

#### National Weather Forecast



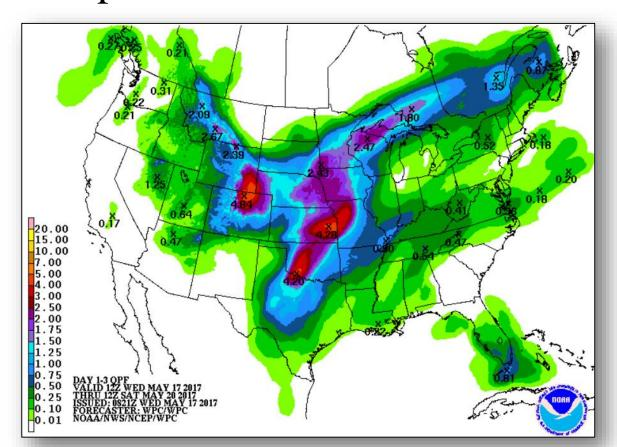


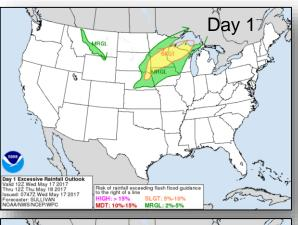


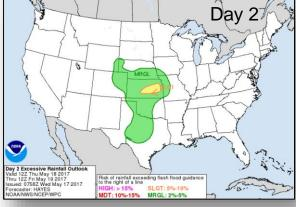
Today Tomorrow

#### Precipitation Forecast / Flash Flood Risk





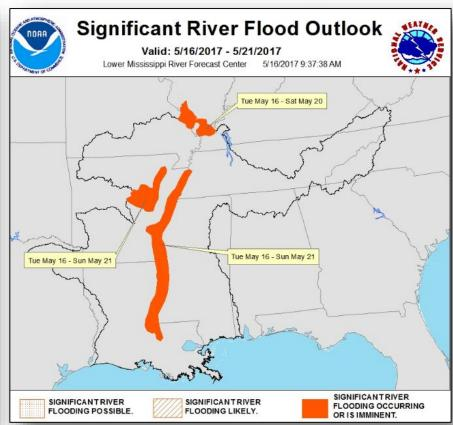




#### Significant River Flood Outlook

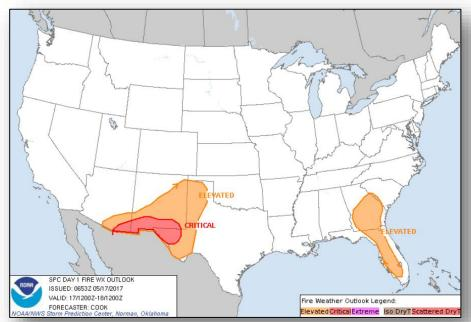


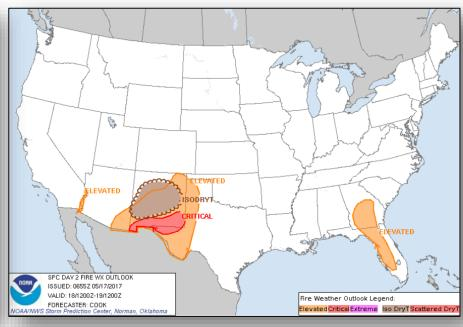




#### Fire Weather Outlook



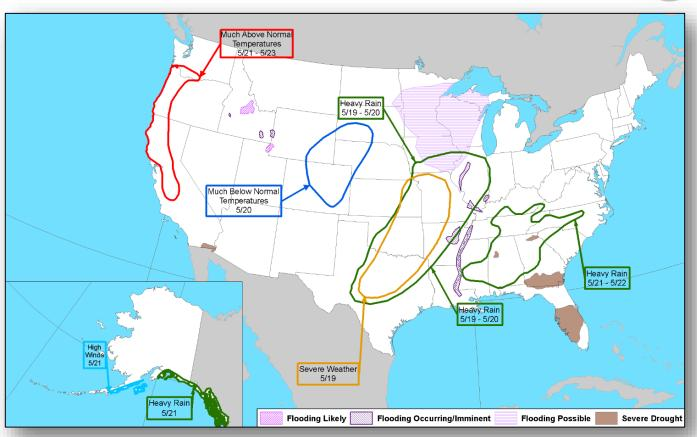




Today Tomorrow

### Hazards Outlook – May 19-23






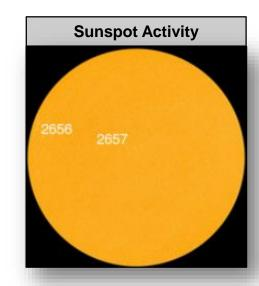
### Space Weather



	Space Weather Geomagnetic Storms		Solar Radiation	Radio Blackouts
Past 24 Hours	None	None	None	None
Next 24 Hours	Moderate	G2	None	None

For further information on NOAA Space Weather Scales refer to <a href="http://www.swpc.noaa.gov/noaa-scales-explanation">http://www.swpc.noaa.gov/noaa-scales-explanation</a>





## Wildfire Summary



Fire Name	FMAG#	Acres	Percent	Evacuations		Fatalities					
(County)	(Approved Date)	Burned	Contained	(Residents)	Threatened	Damaged	Destroyed	/ Injuries			
	Georgia (1)										
West Mims Fire (Charlton)	5181-FM-GA (May 8)	152,231 (+84)	23% (+5%)	Lifted	800 homes and 9 other structures	0	4 minor structures	0/6			

### National Fire Activity



#### National Preparedness Level: 2

#### NICC Incident Management Situation Report:

Initial attack activity Light (335 new fires)

New large fires 7
Large fires contained 1
Uncontained large fires 9
NIMOs committed 0

Type 1 IMTs committed 1 (of 22 teams)
Type 2 IMTs committed 1 (of 46 teams)



**National Preparedness Level 2:** Several Geographic Areas are experiencing high to extreme fire danger. Wildland fire activity is increasing, and large fire are occurring in one (1) or more Geographic Areas. Minimal mobilization of resources from other Geographic Areas is occurring. There is moderate commitment of National Resources with the potential to mobilize additional resources from other Geographic Areas.

#### Joint Preliminary Damage Assessments



Pagion	State /	Event		Number of	Start – End	
Region	Location	Event	IA/PA	Requested	Completed	Start – Enu
	New York	Winter Storm Event	IA	0	0	N/A
11	INEW TOIK	March 13-15, 2017	PA	30	28	Mar 30 – TBD
	Arkansas	Severe Storms, Tornadoes and Flooding	IA	21	14	May 10 – TBD
VI		April 28, 2017 and continuing	PA	31	2	May 15 – TBD
VI	Oklahama	Severe Storms, Straight-line Winds, and	IA	5	5	May 8 – May 11
	Oklahoma	Flooding April 28-May 2, 2017		31	18	May 8 – TBD
	Kansas VII	Winter Weather and Flooding	IA	0	0	N/A
\/II		April 28, 2017 and continuing	PA	32	6	May 10 – TBD
VII		Severe Weather and Flooding April 28, 2017 and continuing		37	23	May 10 – TBD
	Missouri			47	18	May 10 – TBD

### Disaster Requests & Declarations



Declaration Requests in Process	Requests APPROVED (since last report)	Requests DENIED (since last report)	
4	Date Requested	0	0
ND – DR Civil Unrest	April 29, 2017		
ID – DR Flooding, Landslides, and Mudslides	May 2, 2017		
MS – DR Severe Storms, Tornadoes, Straight-line Winds, and Flooding	May 11, 2017		
NH – DR Severe Winter Storm	May 11, 2017		

### Readiness – Deployable Teams and Assets



Resource	Force Strength	Availab	e De	eployed	Other	Cadres with less than 25% availability
Total Workfor	ce 10,400	6,514 62	%	2,580	1,306	None
National	East 1:	B-48	JFO:	9-DR-WA Lakewood, WA	4310-DR-ID JFO: Boise, ID	Sait Lake City, UT R-VIII MAT (431-DR) VIPO: Benver, CO VIPO: Kansas City, MO VIPO: 11
IMATs*	East 2:	Charli		: Thomas J. Dargan	FCO: Timothy B. Manr R-X IMAT (JFO)	FCO: Nancy M. Casper FCO: Michael L. Parker PRIS: 18
	West:	B-2		1	E TOPO	Deployed Teams Deployed Teams
	Assigned:	13			MASSIE	
Regional	Available:	7				7 MF ND NE
IMATs	PMC / NMC:	0		1	OR ST	
	Deployed:	6				
	Assigned:	28		Stand	1	WY ME
US&R	Available:	28		化学	NV	NE LA
o o o o o o o o o o o o o o o o o o o	PMC / NMC:	0		STATE OF THE PARTY	TIE	IL IN OH
	Deployed:	0			X C F	4285-DR-NC JRO: Durham, NC
	Assigned:	36		1	The same of the sa	SMO NYY FCO: Elizabeth Turner
MERS	Available:	36		200	Jy	This process of the second of
2.1.0	NMC:	0	4301	1-DR-CA	A	1234 DR 504
	Deployed:	0	4302	5-DR-CA 2-DR-Hoopa Valley	Tribe	A297-OR-GA JFO: Warner Robins, GA
	Assigned:	36	4312	8-DR-CA 2-DR-RRT : Sacramento, CA	4303-DR-NV 4307-DR-NV	FCO: Warren J. Riley
FCO	Available:	11	FCO:	: Sacramento, CA D: Timothy J. Scranto (-2 IMAT (JFO)		4283-DR-FL
	PMC / NMC:	6	I I		R-IX-1 IMAT (	JFO: Maitland, FL
	Deployed:	19				
	Assigned:	11				4277-DR-LA JFO: Baton Rouge, LA  LA Recovery Office Baton Rouge, LA  Vigilant Guard (Exercise) St. Thomas, USVI
FDRC	Available:	6		As of 7:00	a.m. EDT May 1	FCO: William J. Doran III Manager: Michael Womack R-II IMAT
- Ditto	PMC / NMC:	3		A3 01 7.00	. u.m. LDT IVIDY 1	7, 2017
	Deployed:	2				

<sup>\*</sup>B-2 Status: Assemble < 2-hrs, On Site < 18-hrs; B-48 Status: Assemble and deploy < 48hrs; Charlie Status: No team assemble time requirement

#### Readiness – Activation Teams



Resource	Status	Total	Status	Activated Team	Activation Level	Activation Times	Reason/Comments
NWC		5	Not Activated				
NRCC		2	Not Activated				NRCS Gold Team – May primary
HLT		1	Not Activated				Deactivated for the season
RWCs/MOCs		10	Not Activated				
RRCCs		10	Not Activated				

Back-up Regions (May 15-21): II, III, and VI



FEMA's mission is to support our citizens and first responders to ensure that as a nation we work together to build, sustain, and improve our capability to prepare for, protect against, respond to, recover from, and mitigate all hazards.